
Ikaria Island Explore and Experience

Second Edition - eBook version



Ikaria Island Explore and Experience

A Travel and Walking Guide with maps by Charlene Caprio and Lefteris Tsouris

Editors: Peter Wan, Selene Hellström, Katherine Tsantiris

Second Edition, eBook version

A Wooden Hull Press edition 2020

© Wooden Hull Press, CT U.S.A.

Contact us at info@woodenhullpress.com

This is your personal copy of the eBook "Ikaria Island, Explore and Experience." This eBook contains visible and invisible traces such as buyer's name and email, watermarks and encrypted traceable pixels in photos and maps.

Sharing or distributing this copy by any means and for any reason, is strictly prohibited by European, U.S.A. and international intellectual property laws.

The digital traces incorporated in this copy can lead back to the original buyer, who in case of illegal distribution will be held liable.

Wooden Hull Press

This personal copy belongs to:

Important Notices

The authors do not warrant that the data or information in this Guide, or the data or information of third party links or resources referenced in this Guide, will be accurate and/or error-free. We do not assume responsibility for any errors, mistakes, mishaps or misinterpretations as well as for the accuracy, correctness, topicality or quality of the information provided.

Updates, Feedback and Inquiries

Although the authors walked the routes highlighted in this Guide in the summer of 2018, Ikaria's landscape is not constant. Paths may alter from landslides and other conditions, and markers and signs may shift. Also, as we are only human, there may be some errors in this Guide. Please help keep this Guide updated and accurate. Record errors, notable details and route changes and send them to us. If you own a GPS device or a smartphone with GPS tracking, please send us the data information. Kindly address all correspondence to: contact@ikariaguidebook.com.

Safety

Safety is an important concern for all outdoor activities and must always be placed first. We cannot alert you to every hazard or anticipate the limitations of every reader. The descriptions of roads, routes and other matters in this Guide are not an indication that a particular road, footpath or route will be safe for you. When you follow information and routes suggested in this Guide, you assume responsibility for your own safety. Keep informed on weather conditions at all times, which may change rapidly, and stay alert to your own body and the conditions of the path or road, your water and food supply, the time of day and your general surroundings. Use common sense and always assume that you

Introduction

Ikaria Island, also spelled 'Icaria' (**Gr.: Ικαρία**), located in Greece's Eastern Aegean region, is a world of its own. Craggy mountains reach across its elongated spine, giving Ikaria the shape of a stretched out peanut. This relatively small island boasts a complex topography of high ridgelines, steep slopes, plateaus, valleys, waterfalls, canyons, rivers, ponds, sandy and rocky beaches and other natural wonders.

But Ikaria has remained largely a secret. Not much can be descried when gazing up from Ikaria's shores. For centuries Ikaria's population lived deep in the mountains, carving out homes in scattered hamlets, often to hide from pirates and other invaders. As centuries progressed, Ikaria stayed relatively isolated due to its lack of natural harbors and its rugged terrain.

In turn, Ikaria's natural environment flourished with relatively little interference. Today, Ikaria is home to a wide variety of flora and fauna (including some rare and endangered species), spreading over a dramatic landscape of microclimates. Hot and sunny summers give way to cold, rainy winters, supporting plush vegetation and rich seasonal varieties. Many flowers (orchids, larkspurs, cyclamen, oleanders, bell flowers, etc.) grow wild on the island. Ikaria's local population, depending largely on subsistence farming, communal ties and stout individualism, has adapted to the island's conditions with pride.

It isn't a surprise that Ikaria's secrets are now being discovered. Locals celebrate their 100th birthday more frequently than in most places in the world, and people want to know why. Ikaria indeed has secrets on how to live long with a simplicity that surmounts any wealth. However, they are still secrets only because not many people experience Ikaria the way that Ikarians do.

We believe that the best way to understand Ikaria is by exploring the island's

footpaths, called 'monopatia' (Gr.: μονοπάτια). Spanning over 150km in a configuration akin to a giant spider web over the island, Ikaria's footpaths evolved over hundreds of years. Many of them connect remote villages with rivers, watermills, forests, mountain peaks, sea areas, more natural elements and other villages. The footpaths also reach areas inaccessible by vehicles and traverse the mountains' inner folds.

By exploring the footpaths, you will start to discover Ikaria's unique environment and culture. You will witness locals going about their daily lives, gathering herbs, farming, shepherding, conversing at cafes, and maybe even slaughtering a goat over a tree stump. You will smell Ikaria's air scented with fruits, spices and flowers. You will hear kids (baby goats) hurrying through the woods, honeybees buzzing around thyme bushes and rivers flowing down valleys. You will feel Ikaria's winds, mists and shrubs wrap around your body and the climate of dry, rocky plateaus. You may also encounter abandoned villages and 'anti-pirate' houses. You will undoubtedly taste local food and dine alongside Ikarians.



Ikaria's rich natural environment, observed by one of its grazers

TABLE OF CONTENTS

Important Notices	3
Introduction	5
How To Use This Guide	11
Ikaria Map for Smartphones and Tablets	11
Brief History of Ikaria	14
From Myth to Reality: Do not fly too close to the Sun	14
History up to the Present	16
Ancient Ikaria	17
The Byzantines, the Ottomans and the Pirates	19
Modernity	20
The Greek Crisis, Creativity and Cultivation	22
Ikaria's Museums	24
Planning Your Visit To Ikaria	27
When to Visit	27
Getting to Ikaria	29
What to Bring	30
Where to Stay	31
How to Get Around	34
Tour Companies	36
Car, motorbike and bicycle rental companies	36
Visas and Money	37
Spotlight: The Ikarian Road Network Paradox	38
Ikarian Life, Food And Fun	41
The Ikarian Way	41
Ikarian Food	42
Restaurants and Tavernas	45
Cafes and Coffee	47
Bakeries	48
Local Ikarian Products	49
Religion, Churches and Monasteries	52
Spotlight: Ikaria's Festivals (Panigiria)	54
Spotlight: Ikaria's Thermal Hot Springs	56

Ikaria's Natural Environment	58
Ecosystems and Microclimates	58
Ikaria's Geology	59
Ikaria's Flora	60
Ikaria's Fauna	62
Life in the Seas	63
The Ikarian Sky	64
Environmental Protection	64
Ikaria's Footpaths - 10 Selected Routes	67
Preparing for the Walks	68
Hiker's Code of Ethics	70
Map Legend and Notes	72
ROUTE 1: Chalari Canyon (Christos - Nas)	74
ROUTE 2: Spanaioi Watermill and Monastery of Mounte	79
ROUTE 3: Pezi, Ryaka Waterfall & Selini Pool	82
ROUTE 4: Ranti Forest and Cave Walk	87
4a. Ranti Forest Walk	87
4b. Petropouli, Herbal and Cave Walk	91
ROUTE 5: Koskinas Castle and Mount Atheras Cliff Walk	93
5a. Koskinas Castle	93
5b. Mt. Atheras Cliff Walk	94
ROUTE 6: Exploring Arethousa & Karavostamo	97
ROUTE 7: Ikaria's Western Edge & Villages	102
7a: "Kavo Papas" Lighthouse	102
7b: Vrakades to Lagkada	105
ROUTE 8: Drakano Tower, Agios Georgios, and the WWII Bunker	109
ROUTE 9: Agia Kyriaki Hot Spring and Iero Beach	112
9a. Agia Kyriaki Hot Spring	112
9b. Iero Beach	113
ROUTE 10: Xylosyrtis (Papas) Watermill and Lefkada Hot Spring	116
Fournoi Islands - A Walking Route	119
Fournoi Village - Churches Panorama walk	121
Acknowledgements	125

Ikarians also enjoy a peculiar mix of seclusion and openness. They stubbornly beat to the rhythm of their own drum, speak with an eccentric dialect, and prefer to solve problems their own way, while keeping their stress levels low.

Ikaria is not an island of luxury resorts (leave formal attire and high heels at home). It is a place where the people and food are genuine, keeping to traditional living and communal ties. Butchers provide fresh meat from local farms. Spices and herbs like oregano, rosemary and 'mountain tea' are picked from the wild. Figs, apples, grapes, lemons and chestnuts grow along roads and footpaths. Olive oil is locally made, and Ikaria's strong wine is said to be related to the Pramnian wine mentioned in Homer's Iliad.

In short, Ikarians do not try to rise above their own modest fate of what it means to be human and to carve out a life, using resources offered and shared amongst a small island community and its environment.



Faros (also called Fanari) beach in the early evening

WHEN ON IKARIA

- -Take off your watch and bury your stress in the sand.
- -Breathe the fresh air and smell the wild herbs.
- -Taste Ikarian local dishes, wine and honey.
- -Chat with farmers and dance at the panigiria.
- -Explore the mountain plateaus of Pezi.
- -Relax in quaint mountain villages like Christos and Akamatra.
- -Listen to the sounds of Mother Nature.
- -Search for Ikaria's 'anti-pirate' houses and lizards.
- -Swim at popular beaches like Livadi, Mesakti and Faros.
- -Enjoy romantic hideaways like Trapalou, Seychelles and Iero.
- -Bathe in Ikaria's thermal hot springs, known since ancient times.
- -Walk Ikaria's footpaths to explore how Ikaria is a world of its own.



The Ikarus Monument welcomes you at the port of Agios Kirykos

History up to the Present

Ikaria's location, climate and geography have strongly influenced the development of its history and culture, from ancient times up to the present. Ikaria is located about 57km west of the Turkish coast and 225km east of Athens. The island has an east-west orientation, extending about 40km long and 9km wide. It has limited natural harbors, rocky shorelines, and steep mountains. It experiences Mediterranean hot, sunny summers and cold, stormy winters with a good amount







the right fork. Open the gate (closing it behind you) and drive about 0.5km to park. Walking toward the end of that road, a rock has a marble plaque bearing words in ancient Greek "BIA MHAEN IIPATTEIN" probably referencing a saying of the Greek poet, Cleobulus, "If you practice violence you get nothing out of it/gain nothing out of it." Here the footpath descends scratchy terrain to the lighthouse. There are few colored (mainly red) markers. If you descend in a zig-zag pattern, you'll probably locate the faint footpath, albeit partially defined. If you hear yourself complaining on the way back about the climb, think of the guards who carry all their supplies on their backs to the lighthouse!



Look for the Agios Georgios chapel set far below, on the southern side of the lighthouse





127 <u>Table of Contents</u>